




Amban Bhattachye




e-7384

hanganga Reality Private Linux

Ainban Bhatlachya Director/Authorised Signatory MOUSUME GHOSH
LICENSED FOUT VEYBOR
KOLKATA REGISTRATION OFFICE



त्रीयात्र्य भाग



ट्यां है। गाय



ete-Makhomfolkath -Rajarhat 24 PJS (M)

KOL-135

ADE TO SECURITION OF



## Government Of West Bengal Office Of the A.R.A. - II KOLKATA

District:-Kolkata

Endorsement For Deed Number: I - 13261 of 2013 (Serial No. 12616 of 2013 and Query No. 1902L000029583 of 2013)

### On 18/09/2013

# Presentation(Under Section 52 & Rule 22A(3) 46(1), W.B. Registration Rules, 1962)

Presented for registration at 16.00 hrs on :18/09/2013, at the Private residence by Anirban Bhattacharya ,Claimant.

## Admission of Execution (Under Section 58, W.B. Registration Rules, 1962)

Execution is admitted on 18/09/2013 by

- 1. Mani Mohan Nath, son of Late Santosh Kumar Nath, Bhatenda, Thana:-Rajarhat, P.O.:-Rajarhat, District:-North 24-Parganas, WEST BENGAL, India, Pin :-700135, By Caste Hindu, By Profession : Others
- 2. Gouri Rani Nath Alias Gouri Nath, wife of Satya Charan Nath , 109, R B C Road, Naihati, Thana:-Naihati, District:-North 24-Parganas, WEST BENGAL, India, Pin :-743165, By Caste Hindu, By Profession: Others
- Authorised Signatory, Dhanganga Reality Pvt Ltd, 1st Floor, 111, Park Street, Kol, Thana:-Park Street, 3. Anirban Bhattacharya District:-Kolkata, WEST BENGAL, India, Pin:-700016. , By Profession : Others

Identified By T K Nath, son of Late Makhan Lal Nath, Rajarhat, Kol, District:-North 24-Parganas, WEST BENGAL, India, Pin:-700135, By Caste: Hindu, By Profession: Business.

( Anup Kumar Mandal ) ADDL. REGISTRAR OF ASSURANCES-II

### On 19/09/2013

## Certificate of Market Value (WB PUVI rules of 2001)

Certified that the market value of this property which is the subject matter of the deed has been assessed at Rs.-14,95,749/-

Certified that the required stamp duty of this document is Rs.- 74807 /- and the Stamp duty paid as: Impresive Rs.- 5000/-

( Dulal chandra Saha ) ADDL. REGISTRAR OF ASSURANCES-II

### On 23/09/2013

## Certificate of Admissibility (Rule 43, W.B. Registration Rules 1962)

Admissible under rule 21 of West Bengal Registration Rule, 1962 duly stamped under schedule 1A, Article number: 23, 5 of Indian Stamp Act 1899. ADDITION

Payment of Fees:

Amount by Draft

OF ASSURE 2 3 SEP 2013

( Dula! chandraSaha ) ADDL. REGISTRAR OF FSSURANCES-II

EndorsementPage 1 of 2

23/09/2013 13:44:00

	2	
	5	
	4	
	•	



## Government Of West Bengal Office Of the A.R.A. - II KOLKATA

District:-Kolkata

Endorsement For Deed Number: I - 13261 of 2013 (Serial No. 12616 of 2013 and Query No. 1902L000029583 of 2013)

Rs. 16543/- is paid, by the draft number 289379, Draft Date 19/09/2013, Bank Name State Bank of India, DALHOUSIE SQUARE, received on 23/09/2013

( Under Article : A(1) = 16445/- ,E = 14/- ,I = 55/- ,M(a) = 25/- ,M(b) = 4/- on 23/09/2013 )

### Deficit stamp duty

Deficit stamp duty Rs. 69807/- is paid, by the draft number 289378, Draft Date 19/09/2013, Bank: State Bank of India, DALHOUSIE SQUARE, received on 23/09/2013

> ( Dulal chandra Saha ) ADDL. REGISTRAR OF ASSURANCES-II



( Dulai chandraSaha ) ADDL. REGISTRAR OF ASSURANCES-II

EndorsementPage 2 of 2



- 3.1 Mani Mohan Nath, son of Late Santosh Kumar Nath, residing at Village Bhatenda, Post Office Rajarhat, PIN-700135, Police Station Rajarhat, District North 24 Parganas
- 3.2 Gouri Rani Nath alias Gouri Nath, wife of Satya Charan Nath, residing at 109, R.B.C Road, Naihati, PIN-743165, Police Station Naihati, District North 24 Parganas

(collectively Vendors, includes successors-in-interest)

#### And

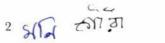
3.3 **Dhanganga Reality Private Limited**, a company incorporated under the Companies Act, 1956, having its registered office at 1st Floor, 111, Park Street, Kolkata-700016, Police Station Park Street (**PAN AAECD4853F**), represented by its authorized signatory, **Anirban Bhattacharya**, son of Giridhari Bhattacharya, of 99A, Park Street, Kolkata-700016, Police Station Park Street

(Purchaser, includes successors-in-interest).

Vendors and Purchaser collectively Parties and individually Party.

#### NOW THIS CONVEYANCE WITNESSES AS FOLLOWS:

- 4. Subject Matter of Conveyance
- Said Property: (1) Land classified as sali (agricultural) measuring 1.0832 (one point 4.1 zero eight three two) decimal, equivalent to 10 (ten) chittack and 22 (twenty two) square feet, more or less [out of 39 (thirty nine) decimal, equivalent to 1 (one) bigha 3 (three) cottah 9 (nine) chittack and 23 (twenty three) square feet, more or less], being a portion of R.S./L.R. Dag No.500, recorded in L.R. Khatian Nos.202/3, 498/1, 508/1 and 528/1 (corresponding to R.S. Khatian No.545), Mouza Bhatenda, J.L. No. 28, Police Station Rajarhat, within the jurisdiction of Rajarhat-Bishnupur No. I Gram Panchayet (RBGP), Sub-Registration District Rajarhat (formerly Bidhannagar), District North 24 Parganas and more fully described in Part I of the 1st Schedule below and the said Dag No.500 is delineated and demarcated on Plan A annexed hereto and bordered in colour Red thereon (First Land) And (2) land classified as sali (agricultural) measuring 0.7223 (zero point seven two two three) decimal, equivalent to 7 (seven) chittack, more or less [out of 26 (twenty six) decimal, equivalent to 15 (fifteen) cottah 11 (eleven) chittack and 30.6 (thirty point six) square feet, more or less], being a portion of R.S./L.R. Dag No.503, recorded in L.R. Khatian Nos.202/3, 498/1, 508/1 and 528/1 (corresponding to R.S. Khatian No.545), Mouza Bhatenda, J.L. No. 28, Police Station Rajarhat, within the jurisdiction of RBGP, Sub-Registration District Rajarhat (formerly Bidhannagar), District North 24 Parganas and more fully described in Part II of the 1st Schedule below and the said Dag No.503 is delineated and demarcated on Plan B annexed hereto and bordered in colour Red thereon (Second Land) And (3) land classified as sali (agricultural) measuring 6.25 (six point two five) decimal, equivalent to 3 (three) cottah 12 (twelve) chittack and 22.5 (twenty two point five) square feet, more or less [out of 25 (twenty five) decimal, equivalent to 15 (fifteen) cottah and 2 (two) chittack, more or less], being a portion of R.S./L.R. Dag No.531, recorded in L.R. Khatian Nos.202/3, 498/1, 508/1 and 528/1 (corresponding to R.S. Khatian No.545), Mouza Bhatenda, J.L. No. 28, Police Station Rajarhat, within the jurisdiction of RBGP, Sub-Registration District Rajarhat (formerly Bidhannagar), District North 24 Parganas and more fully described in Part III of the 1st Schedule below and the said Dag No. 531 is delineated and demarcated on Plan C annexed hereto and bordered in colour Red thereon (Third Land) And (4) land classified as sali (agricultural) measuring 0.4460 (zero point



Hom

1 a CED SOLO

\* \* \* \* \* \*

four four six zero) decimal, equivalent to 4 (four) chittack and 14.3 (fourteen point three) square feet, more or less [out of 16 (sixteen) decimal, equivalent to 9 (nine) cottah 10 (ten) chittack and 40 (forty) square feet, more or less], being a portion of R.S./L.R. Dag No.533, recorded in L.R. Khatian Nos.202/3, 498/1, 508/1 and 528/1 (corresponding to R.S. Khatian No.545), Mouza Bhatenda, J.L. No. 28, Police Station Rajarhat, within the jurisdiction of RBGP, Sub-Registration District Rajarhat (formerly Bidhannagar), District North 24 Parganas and more fully described in **Part IV** of the **1**st **Schedule** below and the said Dag No. 533 is delineated and demarcated on **Plan D** annexed hereto and bordered in colour **Red** thereon (**Fourth Land**), the First Land, the Second Land, the Third Land and the Fourth Land are more fully and collectively described in the **2**nd **Schedule** below (collectively **Said Property**) together with all title, benefits, easements, authorities, claims, demands, usufructs, tangible and intangible rights of whatsoever or howsoever nature of the Vendors in the Said Property and appurtenances and inheritances for access and user thereof.

- 5. Background, Representations, Warranties and Covenants
- 5.1 **Representations, Warranties and Covenants Regarding Title:** The Vendors represent and warrant to and covenant with the Purchaser regarding title as follows:
- Ownership of Santosh's Mother Land: Santosh Kumar Nath alias Santosh Nath 5.1.1 was the recorded owner of (1) land classified as sali (agricultural) measuring 4.3329 (four point three three two nine) decimal, equivalent to 2 (two) cottah 9 (nine) chittack and 42.4 (forty two point four) square feet, more or less [out of 39 (thirty nine) decimal, equivalent to 1 (one) bigha 3 (three) cottah 9 (nine) chittack and 23 (twenty three) square feet, more or less], being a portion of R.S. Dag No.500, recorded in R.S. Khatian No.545, Mouza Bhatenda, J.L. No. 28, Police Station Rajarhat, within the jurisdiction of RBGP, Sub-Registration District Rajarhat (formerly Bidhannagar), District North 24 Parganas (Santosh's First Land) And (2) land classified as sali (agricultural) measuring 2.8886 (two point eight eight eight six) decimal, equivalent to 1 (one) cottah 11 (eleven) chittack and 43.3 (forty three point three) square feet, more or less [out of 26 (twenty six) decimal, equivalent to 15 (fifteen) cottah 11 (eleven) chittack and 30.6 (thirty point six) square feet, more or less], being a portion of R.S. Dag No.503, recorded in R.S. Khatian No.545, Mouza Bhatenda, J.L. No. 28, Police Station Rajarhat, within the jurisdiction of RBGP, Sub-Registration District Rajarhat (formerly Bidhannagar), District North 24 Parganas (Santosh's Second Land) And (3) land classified as sali (agricultural) measuring 25 (twenty five) decimal, equivalent to 15 (fifteen) cottah and 2 (two) chittack, more or less [out of 25 (twenty five) decimal, equivalent to 15 (fifteen) cottah and 2 (two) chittack, more or less], being a portion of R.S. Dag No.531, recorded in R.S. Khatian No.545, Mouza Bhatenda, J.L. No. 28, Police Station Rajarhat, within the jurisdiction of RBGP, Sub-Registration District Rajarhat (formerly Bidhannagar), District North 24 Parganas (Santosh's Third Land) And (4) land classified as sali (agricultural) measuring 1.7840 (one point seven eight four zero) decimal, equivalent to 1 (one) cottah 1 (one) chittack and 12.1 (twelve point one) square feet, more or less [out of 16 (sixteen) decimal, equivalent to 9 (nine) cottah 10 (ten) chittack and 40 (forty) square feet, more or less], being a portion of R.S. Dag No.533, recorded in R.S. Khatian No.545, Mouza Bhatenda, J.L. No. 28, Police Station Rajarhat, within the jurisdiction of RBGP, Sub-Registration District Rajarhat (formerly Bidhannagar), District North 24 Parganas (Santosh's Fourth Land). Santosh's First Land, Santosh's Second Land, Santosh's Third Land and Santosh's Fourth Land being collectively defined as Santosh's Mother Land.





The same will

- 5.1.2 Demise of Santosh Kumar Nath: On or about 7th March, 1984, Santosh Kumar Nath alias Santosh Nath, a Hindu governed by the Dayabhaga School of Hindu law, died intestate, leaving behind him surviving his wife, Bhabani Debi, 2 (two) sons, namely, Bipul Chandra Nath alias Bipul Nath and Mani Mohan Nath (the Vendor No.3.1 herein) and 6 (six) married daughters, namely, Sovarani Nath, Biva Rani Nath, Parul Bala Nath, Ganga Rani Nath, Debi Rani Nath and Gouri Rani Nath alias Gouri Nath (the Vendor No.3.2 herein) as his only legal heiresses and heirs (collectively Legal Heirs Of Santosh Kumar Nath), who jointly inherited the right, title and interest of Late Santosh Kumar Nath in Santosh's Mother Land, each having 1/9th (one ninth) share and/or interest therein.
- 5.1.3 Mutation: Though by way of inheritance, each of the Legal Heirs Of Santosh Kumar Nath are equally entitled to 1/9th (one ninth) share and/or interest in Santosh's Mother Land, but mistakenly and erroneously, only Bhabani Debi, Bipul Chandra Nath alias Bipul Nath, Moni Mohan Nath and Gouri Rani Nath got their names mutated in the records of the Block Land & Land Reforms Office at Rajarhat, in L.R. Khatian Nos. 508/1, 498/1, 528/1 and 202/3, respectively, in respect of the entirety of Santosh's Mother Land while names of the other Legal Heirs Of Santosh Kumar Nath are not recorded.
- 5.1.4 **Demise of Bhabani Debi:** On or about 4th June, 2005, Bhabani Debi, a Hindu governed by the *Dayabhaga* School of Hindu law, died *intestate*, leaving behind her surviving her 2 (two) sons, namely, Bipul Chandra Nath *alias* Bipul Nath and Mani Mohan Nath (the Vendor No.3.1 herein) and 6 (six) married daughters, namely, Sovarani Nath, Biva Rani Nath, Parul Bala Nath, Ganga Rani Nath, Debi Rani Nath and Gouri Rani Nath *alias* Gouri Nath (the Vendor No.3.2 herein) as her only legal heirs and heiresses, who jointly and equally inherited the 1/9th (one ninth) share and/or interest of Late Bhabani Debi in Santosh's Mother Land.
- 5.1.5 Ownership of Santosh's Mother Land: In the abovementioned circumstances, Bipul Chandra Nath alias Bipul Nath, Mani Mohan Nath (the Vendor No.3.1 herein), Sovarani Nath, Biva Rani Nath, Parul Bala Nath, Ganga Rani Nath, Debi Rani Nath and Gouri Rani Nath alias Gouri Nath (the Vendor No.3.2 herein) became the joint and absolute owners of the entirety of Santosh's Mother Land, each having 1/8th (one eighth) share and/or interest therein.
- 5.1.6 **Absolute Ownership of Said Property:** In the abovementioned circumstances, the Vendors [excluding the other surviving Legal Heirs Of Santosh Kumar Nath and Bhabani Debi (since deceased)] have become the joint and absolute owners of 2/8<sup>th</sup> (two eighth) share and/or interest of Santosh's Mother Land. The Said Property, which represents such 2/8<sup>th</sup> (two eighth) share and/or interest of Santosh's Mother Land, is the subject matter of this Conveyance.
- 5.2 Representations, Warranties and Covenants Regarding Encumbrances: The Vendors represent and warrant to and covenant with the Purchaser regarding encumbrances as follows:
- 5.2.1 No Acquisition/Requisition: The Vendors have not received any notice from any authority for acquisition, requisition or vesting of the Said Property and declare that the Said Property is not affected by any scheme of any Local Authority or Government or Statutory Body.







7

1 f cro

y 10 3 4

- 5.2.2 No Excess Land: The Vendors do not hold any excess vacant land under the Urban Land (Ceiling and Regulation) Act, 1976 or any excess land under the West Bengal Land Reforms Act, 1955 or the West Bengal Estates Acquisition Act, 1953.
- 5.2.3 No Encumbrance by Act of Vendors: The Vendors have not at any time done or executed or knowingly suffered or been party or privy to any act, deed, matter or thing, including grant of right of easement, whereby the Said Property or any part thereof can or may be impeached, encumbered or affected in title.
- 5.2.4 **Right, Power and Authority to Sell:** The Vendors have good right, full power, absolute authority and indefeasible title to grant, sell, convey, transfer, assign and assure the Said Property to the Purchaser.
- 5.2.5 No Dues: No tax in respect of the Said Property is due to the local authority and/or any other authority or authorities and no Certificate Case is pending for realization of any dues from the Vendors.
- 5.2.6 **No Right of Preemption:** No person or persons whosoever have/had/has any right of preemption over and in respect of the Said Property or any part thereof.
- 5.2.7 **No Mortgage:** No mortgage or charge has been created by the Vendors by depositing the title deeds or otherwise over and in respect of the Said Property or any part thereof.
- 5.2.8 Free From All Encumbrances: The Said Property is now free from all claims, demands, encumbrances, mortgages, charges, liens, attachments, lis pendens, uses, debutters, trusts, prohibitions, Income Tax attachment, financial institution charges, statutory prohibitions, acquisitions, requisitions, vesting and liabilities whatsoever or howsoever made or suffered by the Vendors or any person or persons having or lawfully, rightfully or equitably claiming any estate or interest therein through, under or in trust for the Vendors or the Vendors' predecessors-in-title and the title of the Vendors to the Said Property is free, clear and marketable.
- 5.2.9 **No Personal Guarantee:** The Said Property is not affected by or subject to any personal guarantee for securing any financial accommodation.
- 5.2.10 No Bar by Court Order or Statutory Authority: There is no order of Court or any other statutory authority prohibiting the Vendors from selling, transferring and/or alienating the Said Property or any part thereof.

#### 6. Basic Understanding

- 6.1 **Sale of Said Property:** The basic understanding between the Vendors and the Purchaser is that the Vendors shall sell the Said Property to the Purchaser, free from all encumbrances of any and every nature whatsoever and with good, bankable and marketable title and together with *khas*, vacant, peaceful and physical possession and the Purchaser shall purchase the same based on the representations, warranties and covenants mentioned in Clauses 5.1 and 5.2 and their respective sub-clauses above.
- 6.2 Surrender/Transfer of Rights: R.S. Ispat Limited, having its office at B-401, 4<sup>th</sup> Floor, City Centre, Salt Lake, Kolkata-700064 (First Company) had contractual transferable interest and/or right in the Said Property. Dreamland Plaza Limited, having its office at Room No.205, 2<sup>nd</sup> Floor, 10A, Hospital Street, Kolkata-700072 (Second Company) had contracted with the Purchaser to cause the sale of the Said





1 8 SEP 2019

Property to the Purchaser directly from the Vendors and to cause the First Company to surrender all its rights, interests and claims, of any and every nature whatsoever, for a consolidated consideration, which included the price to be paid to the Vendors and the compensation to be paid to the First Company as well as the profit of the Second Company. Pursuant to the above, the Second Company is causing sale of the Said Property by the Vendors directly to the Purchaser by this Conveyance. It is also recorded that by virtue of commercial negotiation and amicable settlement with the First Company, the First Company surrendered all its rights, interests and claims, of any and every nature whatsoever, in favour of the Purchaser for mutually agreed consideration and the Second Company also confirmed that it has released/transferred all its rights in the Said Property to the Purchaser, for mutually agreed consideration.


#### 7. Transfer

Hereby Made: Hereby Made: The Vendors hereby sell, convey and transfer to the 7.1 Purchaser the entirety of the Vendors' right, title and interest of whatsoever or howsoever nature in the Said Property, more fully described in the 2nd Schedule below, being (1) the First Land, i.e. land classified as sali (agricultural) measuring 1.0832 (one point zero eight three two) decimal, equivalent to 10 (ten) chittack and 22 (twenty two) square feet, more or less [out of 39 (thirty nine) decimal, equivalent to 1 (one) bigha 3 (three) cottah 9 (nine) chittack and 23 (twenty three) square feet, more or less], being a portion of R.S./L.R. Dag No.500, recorded in L.R. Khatian Nos.202/3, 498/1, 508/1 and 528/1 (corresponding to R.S. Khatian No.545), Mouza Bhatenda, J.L. No. 28, Police Station Rajarhat, within the jurisdiction of RBGP, Sub-Registration District Rajarhat (formerly Bidhannagar), District North 24 Parganas and more fully described in Part I of the 1st Schedule below and the said Dag No.500 is delineated and demarcated on Plan A annexed hereto and bordered in colour Red thereon And (2) the Second Land, i.e. land classified as sali (agricultural) measuring 0.7223 (zero point seven two two three) decimal, equivalent to 7 (seven) chittack, more or less [out of 26 (twenty six) decimal, equivalent to 15 (fifteen) cottah 11 (eleven) chittack and 30.6 (thirty point six) square feet, more or less], being a portion of R.S./L.R. Dag No.503, recorded in L.R. Khatian Nos.202/3, 498/1, 508/1 and 528/1 (corresponding to R.S. Khatian No.545), Mouza Bhatenda, J.L. No. 28, Police Station Rajarhat, within the jurisdiction of RBGP, Sub-Registration District Rajarhat (formerly Bidhannagar), District North 24 Parganas and more fully described in **Part II** of the **1st Schedule** below and the said Dag No.503 is delineated and demarcated on Plan B annexed hereto and bordered in colour Red thereon And (3) the Third Land, i.e. land classified as sali (agricultural) measuring 6.25 (six point two five) decimal, equivalent to 3 (three) cottah 12 (twelve) chittack and 22.5 (twenty two point five) square feet, more or less [out of 25 (twenty five) decimal, equivalent to 15 (fifteen) cottah and 2 (two) chittack, more or less], being a portion of R.S./L.R. Dag No.531, recorded in L.R. Khatian Nos.202/3, 498/1, 508/1 and 528/1 (corresponding to R.S. Khatian No.545), Mouza Bhatenda, J.L. No. 28, Police Station Rajarhat, within the jurisdiction of RBGP, Sub-Registration District Rajarhat (formerly Bidhannagar), District North 24 Parganas and more fully described in Part III of the 1st Schedule below and the said Dag No. 531 is delineated and demarcated on Plan C annexed hereto and bordered in colour Red thereon And (4) the Fourth Land, i.e. land classified as sali (agricultural) measuring 0.4460 (zero point four four six zero) decimal, equivalent to 4 (four) chittack and 14.3 (fourteen point three) square feet, more or less [out of 16 (sixteen) decimal, equivalent to 9 (nine) cottah 10 (ten) chittack and 40 (forty) square feet, more or less], being a portion of R.S./L.R. Dag No.533, recorded in L.R. Khatian Nos. 202/3, 498/1, 508/1 and 528/1 (corresponding to R.S. Khatian No.545), Mouza Bhatenda, J.L. No. 28, Police Station Rajarhat, within the jurisdiction of RBGP, Sub-Registration District Rajarhat (formerly Bidhannagar), District North 24

सार्थ ह्या हुं। भिरु

Parganas and more fully described in **Part IV** of the **1st Schedule** below and the said Dag No. 533 is delineated and demarcated on **Plan D** annexed hereto and bordered in colour **Red** thereon **together with** all title, benefits, easement, authorities, claims, demands, usufructs, tangible and intangible rights of whatsoever or howsoever nature of the Vendors in the Said Property and appurtenances and inheritances for access and user thereof, free from all encumbrances.

- 7.2 **Consideration:** The aforesaid transfer is being made in consideration of a sum of Rs.14,93,129/- (Rupees fourteen lac ninety three thousand one hundred and twenty nine) paid by the Purchaser to the Vendors, receipt of which the Vendors hereby and by the Receipt and Memo of Consideration hereunder written, admit and acknowledge.
- 8. Terms of Transfer
- 8.1 **Salient Terms:** The transfer being effected by this Conveyance is:
- 8.1.1 **Sale:** a sale within the meaning of the Transfer of Property Act, 1882.
- 8.1.2 **Absolute:** absolute, irreversible and perpetual.
- 8.1.3 **Free from Encumbrances:** free from all claims, demands, encumbrances, mortgages, charges, liens, attachments, *lis pendens*, uses, *debutters*, trusts, prohibitions, Income Tax attachments, financial institution charges, statutory prohibitions, acquisitions, requisitions, vesting and liabilities whatsoever or howsoever made or suffered by the Vendors or any person or persons having or lawfully, rightfully or equitably claiming any estate or interest therein through, under or in trust for the Vendors or the Vendors' predecessors-in-title.
- 8.1.4 **Together with All Other Appurtenances:** together with all other rights the Vendors have in the Said Property and all other appurtenances including but not limited to customary and other rights of easements for beneficial use of the Said Property.
- 8.2 **Subject to:** The transfer being effected by this Conveyance is subject to:
- 8.2.1 Indemnification by Vendors: express indemnification by the Vendors about the correctness of the Vendors' title, Vendors' authority to sell and non-existence of any encumbrances on the Said Property and this Conveyance is being accepted by the Purchaser on such express indemnification by the Vendors, which if found defective or untrue at any time, the Vendors shall, at all times hereafter, at the costs, expenses, risk and responsibility of the Vendors, forthwith take all necessary steps to remove and/or rectify. To this effect, the Vendors hereby covenant that the Vendors or any person claiming under the Vendors in law, trust and equity, shall, at all times hereafter, indemnify and keep indemnified the Purchaser and/or the Purchaser's successors-in-interest and assigns, of, from and against any loss, damage, costs, charges and expenses, which may be suffered by the Purchaser and/or the Purchaser's successors-in-interest and assigns by reason of the aforesaid.
- 8.2.2 Transfer of Property Act: all obligations and duties of vendor and vendee as provided in the Transfer of Property Act, 1882, save as contracted to the contrary hereunder.
- 8.3 **Delivery of Possession:** *Khas*, vacant, physical and peaceful possession of the Said Property has been handed over by the Vendors to the Purchaser.



7

- 8.4 Outgoings: All statutory revenue, cess, taxes, surcharge, outgoings and levies of or on the Said Property, relating to the period till the date of this Conveyance, whether as yet demanded or not, shall be borne, paid and discharged by the Vendors, with regard to which the Vendors hereby indemnify and agree to keep the Purchaser fully and comprehensively saved, harmless and indemnified.
- 8.5 **Holding Possession:** The Vendors hereby covenant that the Purchaser and the Purchaser's successors-in-interest and assigns shall and may, from time to time, and at all times hereafter, peacefully and quietly enter into, hold, possess, use and enjoy the Said Property and every part thereof and receive rents, issues and profits thereof and all other benefits, rights and properties hereby granted, sold, conveyed, transferred, assigned and assured or expressed or intended so to be unto and to the Purchaser, without any lawful eviction, hindrance, interruption, disturbance, claim or demand whatsoever from or by the Vendors or any person or persons lawfully or equitably claiming any right or estate therein from under or in trust from the Vendors.
- 8.6 **No Objection to Mutation:** The Vendors declare that the Purchaser shall be fully entitled to mutate the Purchaser's name in all public and statutory records and the Vendors hereby expressly (1) consent to the same and (2) appoint the Purchaser as the constituted attorney of the Vendors and empower and authorize the Purchaser to sign all papers and documents and take all steps whatsoever or howsoever in this regard. Notwithstanding such grant of powers and authorities, the Vendors undertake to cooperate with the Purchaser in all respect to cause mutation of the Said Property in the name of the Purchaser and in this regard shall sign all documents and papers as required by the Purchaser.
- 8.7 **Further Acts:** The Vendors hereby covenant that the Vendors or any person claiming under the Vendors, shall and will from time to time and at all times hereafter, upon every request and at the cost of the Purchaser and/or the Purchaser's successors-in-interest and assigns, do and execute or cause to be done and executed all such acts, deeds and things for further or more perfectly assuring the title of the Said Property.

#### 1st Schedule Part I (First Land)

Land classified as sali (agricultural) measuring 1.0832 (one point zero eight three two) decimal, equivalent to 10 (ten) chittack and 22 (twenty two) square feet, more or less [out of 39 (thirty nine) decimal, equivalent to 1 (one) bigha 3 (three) cottah 9 (nine) chittack and 23 (twenty three) square feet, more or less], being a portion of R.S./L.R. Dag No.500, recorded in L.R. Khatian Nos.202/3, 498/1, 508/1 and 528/1 (corresponding to R.S. Khatian No.545), Mouza Bhatenda, J.L. No. 28, Police Station Rajarhat, within the jurisdiction of Rajarhat-Bishnupur No. I Gram Panchayet, Sub-Registration District Rajarhat (formerly Bidhannagar), District North 24 Parganas and the said Dag No.500 is delineated and demarcated on Plan A annexed hereto and bordered in colour Red thereon and butted and bounded as follows:

On the North

: By land belonging to R.S./L.R. Dag No.478

On the East

: By land belonging to R.S./L.R. Dag Nos.494 and 495

On the South

: By land belonging to R.S./L.R. Dag No.499

On the West

: By land belonging to R.S./L.R. Dag Nos.501/716 and

478(P)

भाग स्थाय



ADDITIONAL DEGISTRAR
GEA
1 8 SEP 2019

**Together with** all title, benefits, easements, authorities, claims, demands, usufructs, tangible and intangible rights of whatsoever or howsoever nature of the Vendors in the First Land and appurtenances and inheritances for access and user thereof.

#### Part II (Second Land)

Land classified as sali (agricultural) measuring 0.7223 (zero point seven two two three) decimal, equivalent to 7 (seven) chittack, more or less [out of 26 (twenty six) decimal, equivalent to 15 (fifteen) cottah 11 (eleven) chittack and 30.6 (thirty point six) square feet, more or less], being a portion of R.S./L.R. Dag No.503, recorded in L.R. Khatian Nos.202/3, 498/1, 508/1 and 528/1 (corresponding to R.S. Khatian No.545), Mouza Bhatenda, J.L. No. 28, Police Station Rajarhat, within the jurisdiction of Rajarhat-Bishnupur No. I Gram Panchayet, Sub-Registration District Rajarhat (formerly Bidhannagar), District North 24 Parganas and the said Dag No.503 is delineated and demarcated on Plan B annexed hereto and bordered in colour Red thereon and butted and bounded as follows:

On the North
On the East
On the South
On the West

By land belonging to R.S./L.R. Dag No.502
By land belonging to R.S./L.R. Dag No.679
By land belonging to R.S./L.R. Dag No.679
By land belonging to R.S./L.R. Dag No.509

**Together with** all title, benefits, easements, authorities, claims, demands, usufructs, tangible and intangible rights of whatsoever or howsoever nature of the Vendors in the Second Land and appurtenances and inheritances for access and user thereof.

#### Part III (Third Land)

Land classified as sali (agricultural) measuring 6.25 (six point two five) decimal, equivalent to 3 (three) cottals 12 (twelve) chittack and 22.5 (twenty two point five) square feet, more or less [out of 25 (twenty five) decimal, equivalent to 15 (fifteen) cottals and 2 (two) chittack, more or less], being a portion of R.S./L.R. Dag No.531, recorded in L.R. Khatian Nos.202/3, 498/1, 508/1 and 528/1 (corresponding to R.S. Khatian No.545), Mouza Bhatenda, J.L. No. 28, Police Station Rajarhat, within the jurisdiction of Rajarhat-Bishnupur No. I Gram Panchayet, Sub-Registration District Rajarhat (formerly Bidhannagar), District North 24 Parganas and the said Dag No.531 is delineated and demarcated on Plan C annexed hereto and bordered in colour Red thereon and butted and bounded as follows:

On the North

By land belonging to R.S./L.R. Dag No.537

By land belonging to R.S./L.R. Dag No.532

On the South
On the West

By land belonging to R.S./L.R. Dag No.578

By land belonging to R.S./L.R. Dag Nos.530, 540 and 541

**Together with** all title, benefits, easements, authorities, claims, demands, usufructs, tangible and intangible rights of whatsoever or howsoever nature of the Vendors in the Third Land and appurtenances and inheritances for access and user thereof.

ARM

18 मार १ व्याज्ञ





#### Part IV (Fourth Land)

Land classified as *sali* (agricultural) measuring 0.4460 (zero point four four six zero) decimal, equivalent to 4 (four) *chittack* and 14.3 (fourteen point three) square feet, more or less [out of 16 (sixteen) decimal, equivalent to 9 (nine) *cottah* 10 (ten) *chittack* and 40 (forty) square feet, more or less], being a portion of R.S./L.R. *Dag* No.533, recorded in L.R. *Khatian* Nos.202/3, 498/1, 508/1 and 528/1 (corresponding to R.S. *Khatian* No.545), *Mouza* Bhatenda, J.L. No. 28, Police Station Rajarhat, within the jurisdiction of Rajarhat-Bishnupur No. I *Gram Panchayet*, Sub-Registration District Rajarhat (formerly Bidhannagar), District North 24 Parganas and the said *Dag* No. 533 is delineated and demarcated on **Plan D** annexed hereto and bordered in colour **Red** thereon and butted and bounded as follows:

On the North
On the East
By land belonging to R.S./L.R. Dag No.533/717
By land belonging to R.S./L.R. Dag No.477
On the South
On the West
By land belonging to R.S./L.R. Dag No.528
By land belonging to R.S./L.R. Dag No.532

**Together with** all title, benefits, easements, authorities, claims, demands, usufructs, tangible and intangible rights of whatsoever or howsoever nature of the Vendors in the Fourth Land and appurtenances and inheritances for access and user thereof.

#### 2<sup>nd</sup> Schedule (Said Property) [Subject Matter of this Conveyance]

Land classified as sali (agricultural) measuring 1.0832 (one point zero eight three two) decimal, equivalent to 10 (ten) chittack and 22 (twenty two) square feet, more or less [out of 39 (thirty nine) decimal, equivalent to 1 (one) bigha 3 (three) cottah 9 (nine) chittack and 23 (twenty three) square feet, more or less], being a portion of R.S./L.R. Dag No.500, recorded in L.R. Khatian Nos.202/3, 498/1, 508/1 and 528/1 (corresponding to R.S. Khatian No.545), Mouza Bhatenda, J.L. No. 28, Police Station Rajarhat, within the jurisdiction of Rajarhat-Bishnupur No. I Gram Panchayet, Sub-Registration District Rajarhat (formerly Bidhannagar), District North 24 Parganas and more fully described in Part I of the 1st Schedule above

Land classified as sali (agricultural) measuring 0.7223 (zero point seven two two three) decimal, equivalent to 7 (seven) chittack, more or less; fout of 26 (twenty six) decimal, equivalent to 15 (fifteen) cottah 11 (eleven) chittack and 30.6 (thirty point six) square feet, more or less], being a portion of R.S./L.R. Dag No.503, recorded in L.R. Khatian Nos.202/3, 498/1, 508/1 and 528/1 (corresponding to R.S. Khatian No.545), Mouza Bhatenda, J.L. No. 28, Police Station Rajarhat, within the jurisdiction of Rajarhat-Bishnupur No. I Gram Panchayet, Sub-Registration District Rajarhat (formerly Bidhannagar), District North 24 Parganas and more fully described in **Part II** of the **1**<sup>st</sup> **Schedule** above

Land classified as sali (agricultural) measuring 6.25 (six point two five) decimal, equivalent to 3 (three) cottah 12 (twelve) chittack and 22.5 (twenty two point five) square feet, more or less [out of 25 (twenty five) decimal, equivalent to 15 (fifteen) cottah and 2 (two) chittack, more or less], being a portion of R.S./L.R. Dag No.531, recorded in L.R. Khatian Nos.202/3, 498/1, 508/1 and 528/1 (corresponding to R.S. Khatian No.545), Mouza Bhatenda, J.L. No. 28, Police Station Rajarhat, within the jurisdiction of Rajarhat-Bishnupur No. I Gram Panchayet, Sub-Registration District Rajarhat (formerly





1 8 SEP 2019

Bidhannagar), District North 24 Parganas and more fully described in **Part III** of the **1st Schedule** above

Land classified as *sali* (agricultural) measuring 0.4460 (zero point four four six zero) decimal, equivalent to 4 (four) *chittack* and 14.3 (fourteen point three) square feet, more or less [out of 16 (sixteen) decimal, equivalent to 9 (nine) *cottah* 10 (ten) *chittack* and 40 (forty) square feet, more or less], being a portion of R.S./L.R. *Dag* No.533, recorded in L.R. *Khatian* Nos.202/3, 498/1, 508/1 and 528/1 (corresponding to R.S. *Khatian* No.545), *Mouza* Bhatenda, J.L. No. 28, Police Station Rajarhat, within the jurisdiction of Rajarhat-Bishnupur No. I *Gram Panchayet*, Sub-Registration District Rajarhat (formerly Bidhannagar), District North 24 Parganas and more fully described in **Part IV** of the **1st Schedule** above

**Together with** all title, benefits, easements, authorities, claims, demands, usufructs, tangible and intangible rights of whatsoever or howsoever nature of the Vendors in the Said Property and appurtenances and inheritances for access and user thereof.

The details of the Said Property are tabulated below:

Mouza	R.S./ L.R. Dag Nos.	L.R. Khatian Nos.	Total Area of Dag (in decimal)	Total Area sold (in decimal)	Name of the Recorded Owners
Bhatenda	500	202/3, 498/1, 508/1 and .528/1	39	1.0832	Gouri Rani Nath alias Gouri Nath, Bipul Chandra Nath alias Bipul Nath, Bhabani Debi and Mani Mohan Nath
Bhatenda	503	202/3, 498/1, 508/1 and 528/1	26	0.7223	Gouri Rani Nath alias Gouri Nath, Bipul Chandra Nath alias Bipul Nath, Bhabani Debi and Mani Mohan Nath
Bhatenda	531	202/3, 498/1, 508/1 and 528/1	25	6.2500	Gouri Rani Nath alias Gouri Nath, Bipul Chandra Nath alias Bipul Nath, Bhabani Debi and Mani Mohan Nath
Bhatenda	533 -	202/3, 498/1, 508/1 and 528/1	16	0.4460	Gouri Rani Nath alias Gouri Nath, Bipul Chandra Nath alias Bipul Nath, Bhabani Debi and Mani Mohan Nath
			Total	8.5015	



न्त्रापु ध्यां



OF AS B SEP 2013

		Saha & Ray
9.	Execution and Delivery	
9.1	In Witness Whereof the Parties ha	we executed and delivered this Conveyance on the
	date mentioned above.	Read over and explained the contents of this document in vernacular by me personally to the Vendors who, after understanding the meaning and purport hereof have put his/her
	स्प्रीश्राप (अपर पपाअ	Eg Mar Tayanta Wath,
		आंब्रे याज
-	Mani Mohan Nath	Gouri Rani Nath alias Gouri Nath
	[Ve	ndors]
	Dhanganga Real	lity Private Limited
	Authorize	ed Signatory chaser]

Witnesses:

Drafted by:

Subhajit De, Advocate

Mahon Noth. Father's Name Wrun Chakrabor afarchal Address TC, K. S Roy Road



OF AN SEP 2013

#### Receipt and Memo of Consideration

Received from the withinnamed Purchaser the withinmentioned sum of Rs.14,93,129/- (Rupees fourteen lac ninety three thousand one hundred and twenty nine) towards full and final payment of the consideration for sale of the Said Property described in the **2<sup>nd</sup> Schedule** above, in the following manner:

Mode	Date	Bank	Amount (Rs.)	Favouring
Pay Order No.383685	17.09.2013	Axis Bank Ltd.	7,46,565.00	Mani Mohan Nath
Pay Order No.383686	17.09.2013	Axis Bank Ltd.	7,46,564.00	Gouri Rani Nath alias Gouri Nath
		Total:	14,93,129/-	

स्त्रीसाय स्मात्र प्रमा भ

ध्रोक्री याज

Mani Mohan Nath

Gouri Rani Nath alias Gouri Nath

[Vendors]

Read over and explained the contents of this document in vernacular by me personally to the Vendors who, after understanding the meaning and purport hereof have put his/her L.T.L/signature in my presence.

Witnesses:

Signature

Name

Signature\_

Mama

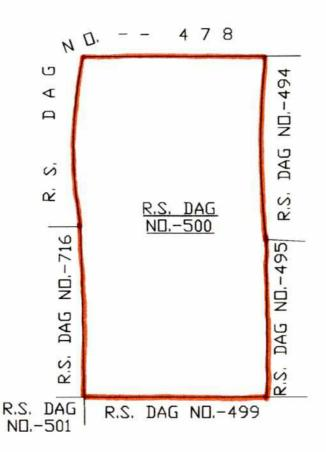


O. A SEP 2013

SITE PLAN OF R.S./L.R. DAG NO.- 500, L.R. KHATIAN NO.- 498/1, 202/1, 508/1 & 528/1, MOUZA - BHATENDA, J.L. NO.- 28, P.S.-RAJARHAT, UNDER RAJARHAT BISHNUPUR 1 NO. GRAM PANCHAYET, DIST.- NORTH 24 PARGANAS.

TOTAL AREA OF DAG NO.500 is 39 DECIMAL





च्या ह्या न्यज्य त्रीसाम्द्रम्य प्रम

Dhanganga Reality Private Limited

Amban Bhattachage

Biroctor/Authorised Signatory

NAME & SIGNATURE OF THE VENDOR/S.:

LEGEND: 1.0832 DECIMAL OUT OF 39 DECIMAL SALI LAND IN R.S/L.R. DAG NO.-500.

SHOWN THUS:

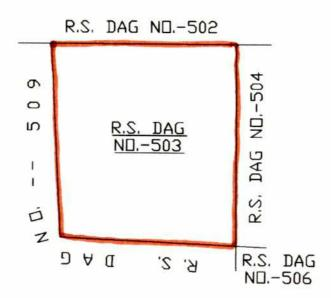


7 1 8 SEP 2013 SITE PLAN OF R.S./L.R. DAG NO.- 503, L.R. KHATIAN NO.- 498/1, 202/1, 508/1 & 528/1, MOUZA - BHATENDA, J.L. NO.- 28, P.S.-RAJARHAT, UNDER RAJARHAT BISHNUPUR 1 NO. GRAM PANCHAYET, DIST.- NORTH 24 PARGANAS.

Total Area in Dag No.503 is 26 Decimal

N





च्या हुं। याज्य त्र्या स्थार प्रयाज्य प्रयाज्य

Dhanganga Reality Private Limited

Amban PhatTache

NAME & SIGNATURE OF THE VENDOR/S.:

LEGEND: 0.7223 DECIMAL OUT OF 26 DECIMAL SALI LAND IN R.S/L.R. DAG NO.- 503.

SHOWN THUS:

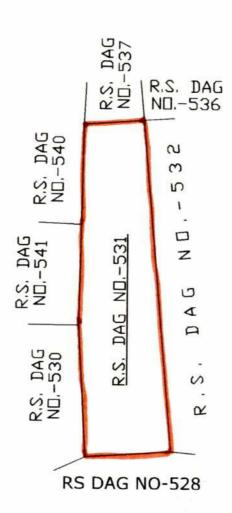


PLANC

SITE PLAN OF R.S./L.R. DAG NO.- 531, L.R. KHATIAN NO.-498/1, 202/1, 508/1 & 528/1, MOUZA - BHATENDA, J.L. NO.- 28, P.S.-RAJARHAT, UNDER RAJARHAT BISHNUPUR 1 NO. GRAM PANCHAYET, DIST.- NORTH 24 PARGANAS.

Total Area in Dag No.531 is 25 Decimal





ट्यां ह्या नाज्य स्री स्थिति पुष्टा

NAME & SIGNATURE OF THE VENDOR/S.:

Amban Bhatta ALI LAND IN R.S/L.R.

LEGEND: 6.2500 DECIMAL OUT OF 25 DECIMAL SALI LAND IN R.S/L.R. DAG NO.-531.

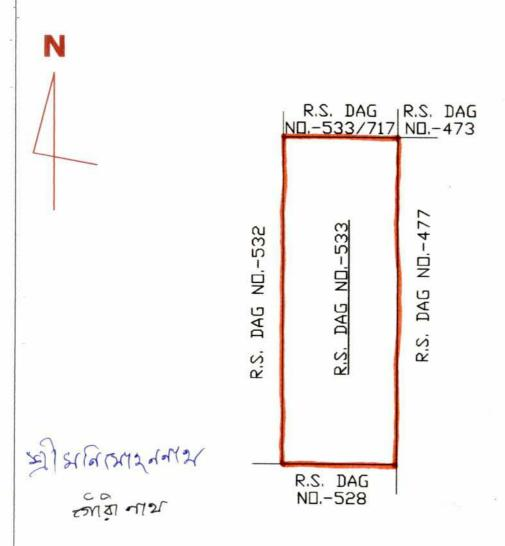
SHOWN THUS:



ADDIMO "" COAR OF ASS" ATA

SITE PLAN OF R.S./L.R. DAG NO.- 533, L.R. KHATIAN NO.- 498/1, 202/1, 508/1 & 528/1, MOUZA - BHATENDA, J.L. NO.- 28, P.S.-RAJARHAT, UNDER RAJARHAT BISHNUPUR 1 NO. GRAM PANCHAYET, DIST.- NORTH 24 PARGANAS.

Total Area in Dag No.533 is 16 Decimal



Dhanganga Reality Private Limited

Andra Thatachyc.

Birector/Authorised Signatory

NAME & SIGNATURE OF THE VENDOR/S.:

LEGEND: 0.4460 DECIMAL OUT OF 16 DECIMAL SALI LAND IN R.S/L.R. DAG NO.- 533.

SHOWN THUS:



VICTORIAN DE SUIS IN

## SPECIMEN FORM TEN FINGER PRINTS

SI. No.	Signature of the executants and/or purchaser Presentants					
	<b>V</b> 7	Little	Ring	Middle (Left	Fore Hand)	Thumb
Am	illom mattachyr,					
,		Thumb	Fore	Middle (Right	Ring Hand)	Little
14						
	-	Little	Nag	Middle (Left	Fore Hand)	Thumb
K	म् अभाष(अत्रच					
		Thumb	Fore	Middle (Right	Ring Hand)	Little
		1 1 1 1 1 1 1 1 1 1 1 1 1 1 1 1 1 1 1				
	2 7/5	Little	Ring	Middle (Left	Fore Hand)	Thumb
	व्याञ्चा भाजा	Thumb	Fore	Middle (Righ	Ring Hand)	Little



ADDRESSED PROPERTY ROLL OF ACT STA

Dated this 18th day of SEPTEMBER, 2013

#### Between

Mani Mohan Nath & Anr. ... Vendors

And

Dhanganga Reality Pvt. Ltd. ... Purchaser

#### CONVEYANCE

8.5015 Decimal Portion of R.S./L.R. Dag Nos.500, 503, 531 and 533 Mouza Bhatenda District North 24 Parganas

#### Saha & Ray

Advocates 3A/1, 3<sup>rd</sup> floor Hastings Chambers 7C. Kiran Sankar Roy Road Kolkata-700001



## Certificate of Registration under section 60 and Rule 69.

Registered in Book - I CD Volume number 39 Page from 2666 to 2687 being No 13261 for the year 2013.



(Dulal chandras aha) 25-September-2013 ADDL. REGISTRAR OF ASSURANCES-II Office of the A.R.A. - II KOLKATA West Bengal